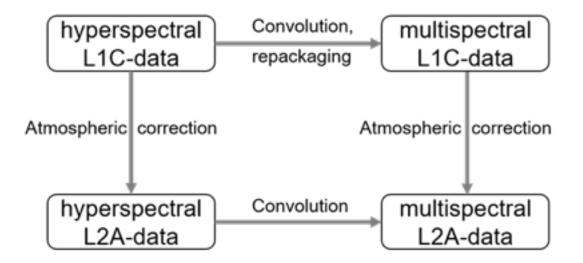
# Harmonization of hyperspectral and multispectral data sets

B. Pflug, R. de los Reyes, S. Saunier, J. Louis, E. Cadau



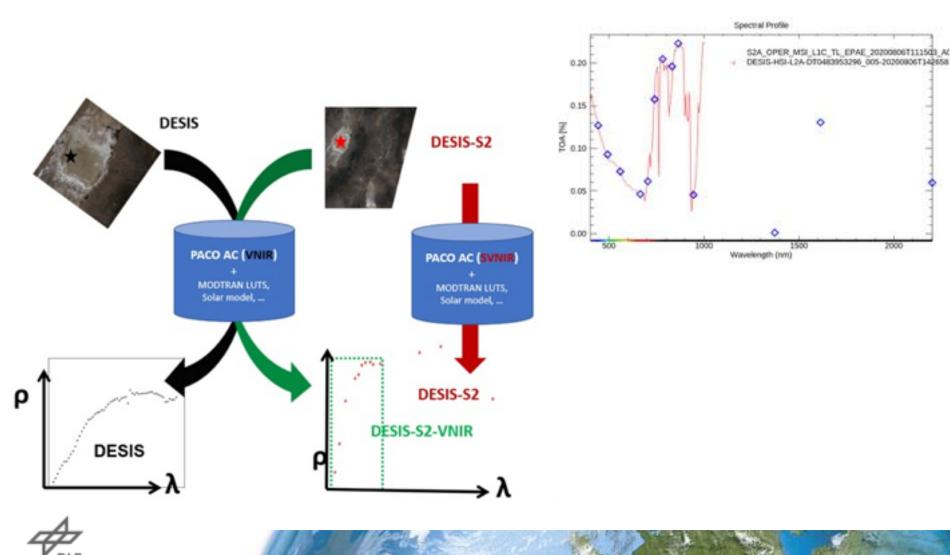
Knowledge for Tomorrow

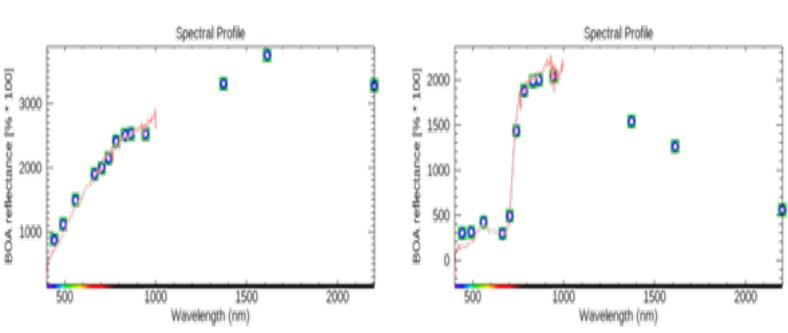
# How to implement space borne hyperspectral data into multispectral time series?



- Two different ways:
  - 1. Keep at multispectral processing
  - 2. Go to hyperspectral processing

### **Comparison of both ways with DESIS and S2 data**





#### **Difference for Surface Reflectance**


DESIS (red line); DESIS-S2-VNIR (blue diamond); DESIS-S2 (green square)

- Differences smaller than uncertainties of reference measurements
  - Difference in blue region: due to scale path radiance
  - Similarity of DESIS-S2-VNIR and DESIS-S2
  - Difference between hyperspectral multispectral at S2 B09 (940 nm) for soil





### **Difference for Water vapour estimation**



DESIS

DESIS-S2-VNIR

DESIS-S2

- Difference between multi-spectral and hyper-spectral (± 0.3 cm at some pixels)
- Different bands used for WV estimation
  - Hyperspectral: 820 nm, with shoulders in the 765 nm and 845 nm range
  - Multispectral: 940 nm, with one shoulder at 865 nm only.
- Mean WV = 2.2 cm for land pixels for all three processing chains

### Conclusions for harmonization of hyperspectral and multispectral data sets

- If L2A hyper-spectral processing is available, also a multispectral (convolved) data set can be created at any time.
- L2A spectra are smoother than L1C; Convolution of L1C spectra might lead to more errors than the convolution of smoother L2A.
- Implementation of space borne hyperspectral missions into multispectral time series by convolution at L2A-level

# Sen2Like experience on data format to ease harmonization and fusion

- Same reference grid / cartographic projection (UTM)
- Unified approach for flagging of cloud, snow, water, shadow
- Same structure for Sun/Viewing Zenith/Azimuth angles ( (per channel / detectors)
- Spectral response reported in a similar way (sampling, Central Wavelengths (CW), FWHM, uncertainties)
- Hyperspectral Format includes CW and FWHM for any bands